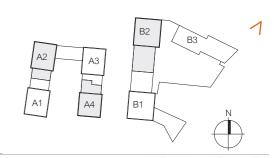




FIG 8.1 - VIEW OF BLOCKS B3, B4 AND B5 FROM THE GREEN




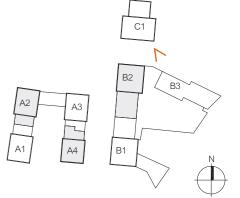


FIG 8.2 - PROPOSED VIEW OF ST ANSELM'S BLOCK LOOKING BACK TOWARDS THE GREEN



140



FIG 8.3 - PROPOSED VIEW OF THE NEW PEDESTRIAN ENTRANCE OPPOSITE THE MANOR HOUSE

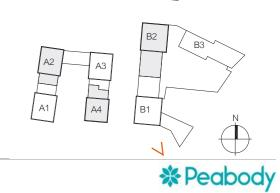




FIG 8.4 - PROPOSED VIEW OF THE PUBLIC REALM FROM WITHIN THE CENTRAL HEART LOOKING NORTH

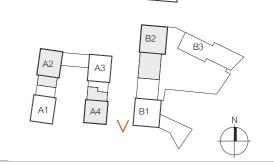




FIG 8.5 - PROPOSED VIEW FROM DOMINION ROAD

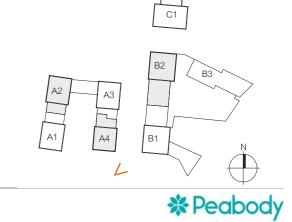




FIG 8.6 - PROPOSED VIEW OF THE PUBLIC REALM FROM WITHIN THE CENTRAL HEART LOOKING NORTH TOWARD BLOCK B

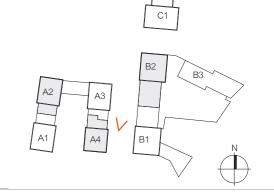
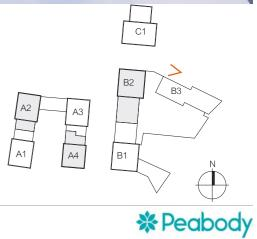




FIG 8.7 - (CLOCKWISE FROM LEFT) PROPOSED VIEW OF BUILDINGS B3, B2 AND C1






FIG 8.8 - PROPOSED VIEW OF THE ENTRANCE OF BUILDING B2

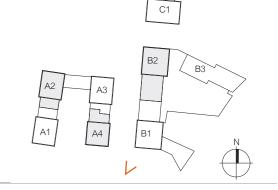
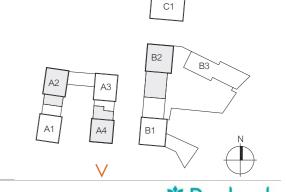




FIG 8.9 - PROPOSED VIEW OF BUILDING A4 FROM DOMINION ROAD LOOKING NORTH






FIG 8.10 - PROPOSED VIEW OF BLOCK A3

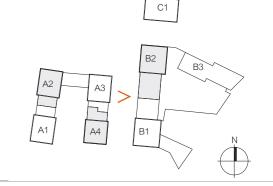




FIG 8.11 - PROPOSED VIEW OF THE MANOR HOUSE APPROACH FROM WITHIN THE SITE

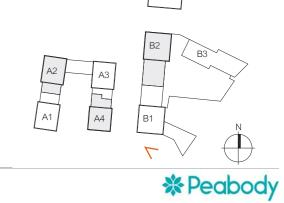




FIG 8.12 - PROPOSED VIEW OF THE PUBLIC REALM AT THE NORTHERN GATEWAY

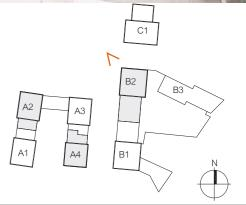




FIG 8.13 - PROPOSED VIEW OF THE PUBLIC REALM AT THE NORTHERN GATEWAY AND THE ENTRANCE TO BLOCK B2

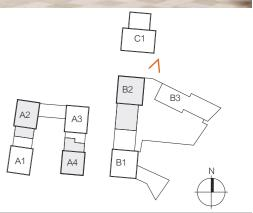
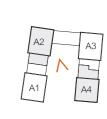
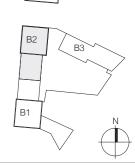




FIG 8.14 - PROPOSED VIEW OF THE SHARED RESIDENTS AMENITY SPACE AT BLOCK A








FIG 8.15 - PROPOSED VIEW OF THE SHARED RESIDENTS AMENITY SPACE AT BLOCK B

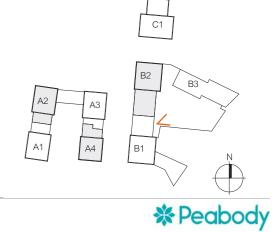




FIG 8.16 - PROPOSED VIEW OF THE SHARED RESIDENTS AMENITY SPACE AT BLOCK B

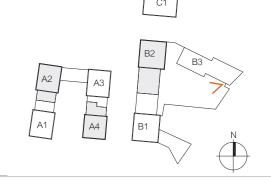




FIG 8.17 - PROPOSED VIEW OF THE SCHEME FROM THE MANOR HOUSE GARDENS

