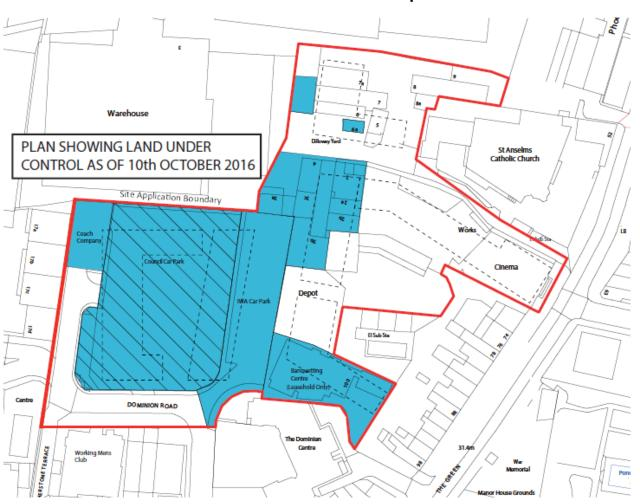
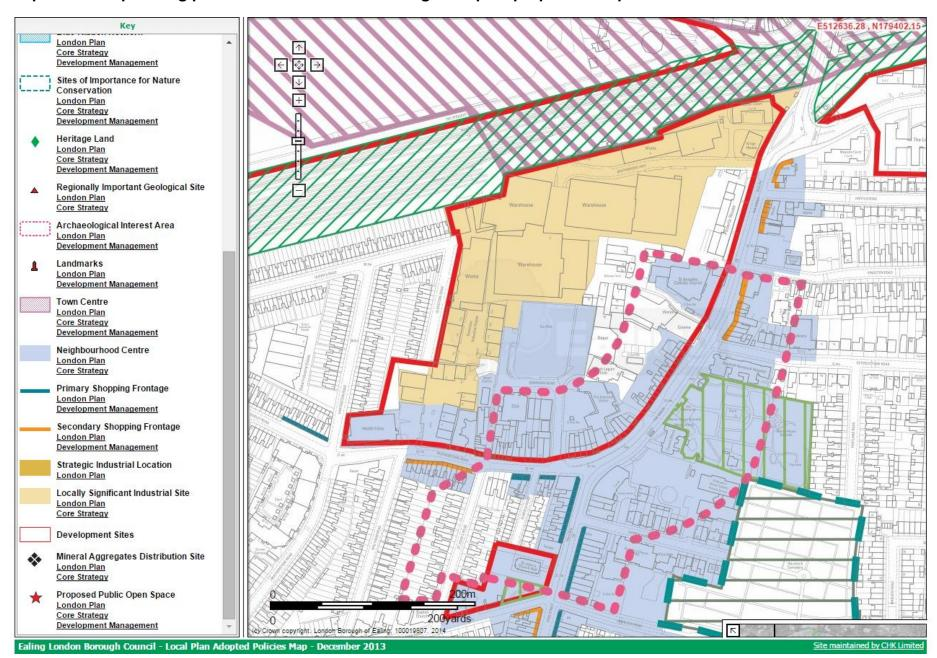
Southall the Green Cabinet Report March 2017

Appendix 2 – maps and plans

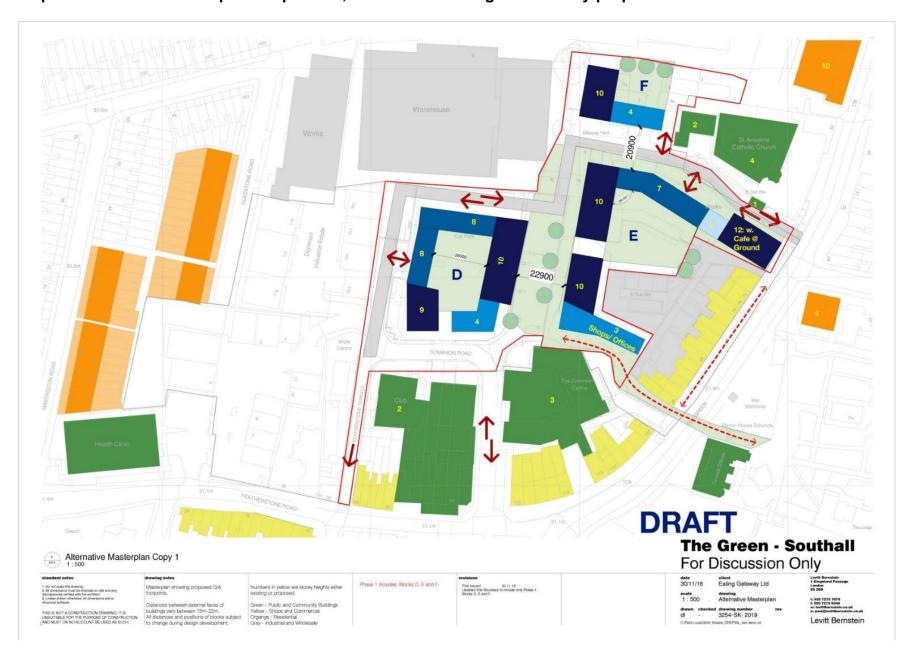
Map 1 – sites being recommended for a comprehensive redevelopment including location of Council car park at Featherstone Terrace and extent of land to be marketed to a developer



Map 2 - SOU8 planning policies as set out in the Ealing local plan proposals map



Map 3 – illustrative masterplan for phase 1; used for modelling and viability purposes



Map 4 – GLA suggested approach to phasing

